MMB NOV 17 2005

AMENDMENT TO JOINT RESOLUTION FOR ORDERLY ANNEXATION (MARION AREA #5)

WHEREAS, the City of Rochester (hereinafter "City") and the Town of Marion (hereinafter "Town") previously entered into a Joint Resolution for Orderly Annexation (Marion Area #5) that was approved by the Town on September 14, 1999 and the Common Council of the City on September 20, 1999 (hereinafter referred to as "OA #5"), a copy of which is attached hereto for reference; and,

WHEREAS, the City and Town agreed in OA #5 that given the potential health threat from individual sewage treatment systems within the area designated for_ annexation, there is a need for municipal sanitary sewer and water services; and,

WHEREAS, the Town has requested that the City amend OA #5 to remove one property from OA #5 that is the last property added to the south end of OA #5 and is adjacent to areas not included in OA #5; and,

WHEREAS, the Town has requested that the City amend the OA #5 to add two proporties to the OA #5, the properties are located on the east side of the OA #5 area, the properties have failing well and septic systems and pose a potential health threat, and the connection of the two properties to municipal sanitary sewer and water services is necessary at this time; and,

WHEREAS, the City is willing to amend OA #5 to remove one property from OA #5 and to add two properties to OA #5 that pose a potential health threat, subject to the terms and conditions as set forth herein.

NOW, THEREFORE, BE IT RESOLVED, by the City of Rochester and the Town of Marion as follows:

1. Exhibit A to OA #5, containing the legal description of the properties subject to the orderly annexation agreement, is hereby amended to read as follows:

EXHIBIT A

Auditor's Plat C Lot 3 Legal Description:

Commencing at the northwest corner of the east one half (E1/2) of the Northwest Quarter (NW1/4) of Section 21, Township 106 North, Range 13 West, Olmsted County, Minnesota, running thence South along the west line of said E1/2 a distance of 525.93 feet; running thence Southeasterly along the west line of said E1/2 a distance of 613.13 feet for a place of beginning; thence South 35 degrees 38 minutes West a distance of 146 feet; thence South 54 minutes 22 seconds West a distance of 298.35 feet; thence North 35 degrees 38 minutes West a distance of

MMB NUV 17 200

118 feet; thence North 54 degrees 22 minutes Bast 660 feet to the place of beginning, being a part of Lot 3 Auditor's Plat "C".

Auditor's Plat C Lot 4 Legal Description:

The Southeast 146.0 feet of the Southwest 248.35 feet of the following described tract:

Commencing at the Northwest Corner of the east one half of the Northwest Quarter of Section 21, Town 106 North, of Range 13 West, running thence South along the West line of said East Half (1/2) a distance of 525.93 feet, running thence Southeasterly at an angle of 72 degrees 20 minutes with said West line a distance of 613.13 feet for a place of beginning; running thence South 35 degrees 38 minutes East 264 feet, thence 54 degrees 22 minutes West 660 feet, to the center of trunk highways 20 and 52, running thence North 35 degrees 38 minutes West along the center line of said trunk highways a distance of 264 feet; running thence North 54 degrees 22 minutes East 660 feet to the place of beginning.

And Also,

That part of the Northwest Quarter of Section 21, Township 106 North, Range 13 West, Olmsted County, Minnesota, described as follows:

Beginning at the northwest corner of said Northwest Quarter; thence North 89 degrees 29 minutes 48 seconds East, assumed bearing, along the north line thereof, 1313.29 feet to the east line of the West Half of said Northwest Quarter; thence South 01 degree 23 minutes 50 seconds East, along said east line, 943 feet more or less to the northerly right of way line of C.S.A.H. No. 36; thence southeasterly along said northerly right of way line, 1225 feet more or less, to the easterly extension of the north line of Lot 41, AUDITOR'S PLAT "C"; thence westerly along said line and the north line of Lot 41, a distance of 383.60 feet to the northwest corner thereof; thence southerly along the east line of Lot 40 in said AUDITOR'S PLAT "C", 128.41 feet to the southeast corner thereof; thence westerly 717 feet more or less to the easterly right of way line of 42nd Avenue Southeast; thence northwesterly along said easterly right of way line, 132 feet more or less to the north line of said Lot 40; thence southwesterly 66 feet more or less to a point on the westerly right of way line of said 42nd Avenue Southeast and on the south line of Lot 37 in said AUDITOR'S PLAT "C"; thence westerly along said south line, 889 feet more or less to the west line of the Northwest Quarter of said Section 21; thence North 01 degree 23 minutes 49 seconds West, along said west line, 1906 feet more or less to the point of beginning.

And Also:

That part of the Southwest Quarter of Section 16, Township 106 North, Range 13 West, Olmsted County, Minnesota, described as follows:

MB NOV 17 2005

Beginning at the northwest corner of the Southwest Quarter of said Section 16; thence North 89 degrees 18 minutes 59 seconds East, assumed bearing, along the north line thereof, 1089.00 feet to the northeast corner of HYLAND VIEW SUBDIVISION NUMBER TWO; thence South 01 degree 08 minutes 37 seconds East, along the east line of said SUBDIVISION and along the east line of HYLAND VIEW, 536.15 feet to the southeast corner of said HYLAND VIEW; thence South 89 degrees 18 minutes 59 seconds West, along the south line of HYLAND VIEW, 561.01 feet to the northerly extension of the east line of Lot 4, Crystal Spring Subdivision; thence South 01 degree 08 minutes 37 seconds East, along said line and along the east line of said Lot 4, a distance of 416.25 feet to the northwest corner of Lot 7 in said Subdivision; thence North 89 degrees 24 minutes 23 seconds East, along the north line of said Subdivision, 1056.00 feet to the northeast corner of said Subdivision; thence South 01 degree 08 minutes 37 seconds East, along the east line thereof, 363.00 feet to the south line of the North Half of the Southwest Quarter of said Section 16; thence North 89 degrees 24 minutes 23 seconds East, along said south line, 290.1 1 feet to a point distant 559.89 feet cast of the northwest corner of the Southeast Quarter of the Southwest Quarter of Section 16; thence South 01 degree 06 minutes 07 seconds East. parallel with the west line of said Section, 299.00 feet; thence North 89 degrees 24 minutes 23 seconds East, parallel with the north line of said Southwest Quarter, 345.17 feet; thence South 01 degree 06 minutes 07 seconds East, parallel with the west line of said Southeast Quarter, 364.20 feet; thence South 89 degrees 24 minutes 23 seconds West, 290.87 feet to the northeast corner of OUTDOOR THEATRE SUBDIVISION; thence South 01 degree 15 minutes 12 seconds East, along the east line thereof, 654.40 feet to the south line of said Section 16; thence South 89 degrees 29 minutes 48 seconds West, along the south line thereof, 1927.31 feet to the southwest corner thereof; thence North 01 degree 08 minutes 37 seconds West, along the west line of said Section 16, a distance of 2629.14 feet to the point of beginning.

Excepting therefrom the following:

Auditor's Plat C Lot 37 Legal Description:

Commencing at the Southwest corner of the Northwest Quarter (NW ½), section 21, Township 106, Range 13, running thence North along the West line of said Section a distance of 726.5 feet for a place of beginning, running thence North along said West line a distance of 170 feet, running thence East parallel with the North line of the Southwest Quarter (SW ½) of the Northwest Quarter (NW ½) a distance of 885.05 feet to the center of township road, running thence Southerly along the center of said road a distance of 175.04 feet, running thence West parallel with said North line a distance of 923.32 feet to the place of beginning, excepting the easterly 33 feet thereof for roadway purposes, containing 3.53 acres more or less.

Containing in all, 159 acres more or less.

This proposed annexation area is to include all public right-of-ways and easements within the above described areas.

ali novi z 2006.

2. All other terms and conditions of OA #5 shall remain in full force and effect.

PRESIDENT OF COMMON COUNCIL

ATTEST:

APPROVED THIS Bth DAY OF NOUMBER, 2005.

uden 7. Bade

MAYOR OF SAID CITY

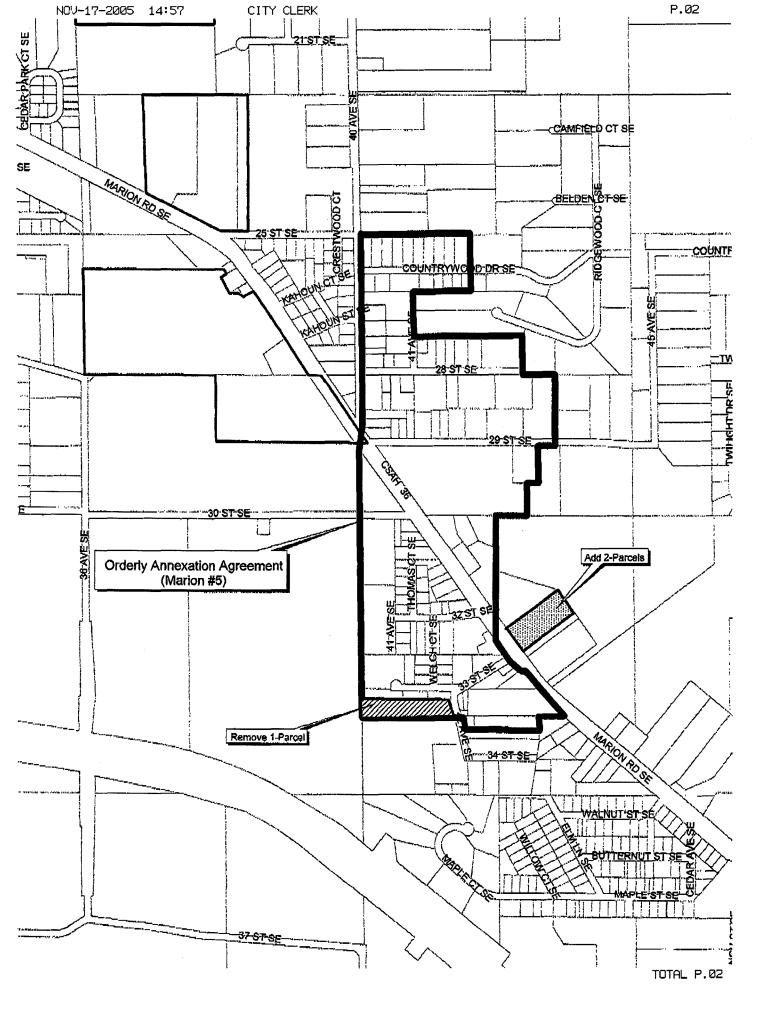
(Seal of the City of Rochester, Minnesota).

PASSED AND ADOPTED BY THE TOWN BOARD OF THE TOWN OF

MARION, MINNESOTA THIS 2005. DAYO

CHAIRM.

ATTEST: <u>Aunet Hoffmann</u> TOWN CLERK



RESOLUTION

BE IT RESOLVED by the Common Council of the City of Rochester that the City execute an amendment to Orderly Annexation Agreement No. 5 between the City and Marion Township.

The Mayor and the City Clerk are authorized and directed to execute the agreement on behalf of the City.

PASSED AND ADOPTED BY THE COMMON COUNCIL OF THE CITY OF

ROCHESTER, MINNESOTA, THIS _____ DAY OF _____ 2005.

PRESIDENT OF SAID COMMON COUNCIL

ATTEST: Meder Ka CLERK

APPROVED THIS Sch DAY OF NOCEMBER, 2005.

erace 7. Brede

MAYOR OF SAID CITY

(Seal of the City of Rochester, Minnesota)

Res05\Execute.OAA Amd1

BEFORE THE

MINNESOTA MUNICIPAL BOARD OR ITS SUCCESSOR

IN THE MATTER OF THE DESCRIPTION OF)	
AN UNICORPORATED AREA IN MARION)	
TOWNSHIP AS IN NEED OF ORDERLY)	JOINT RESOLUTION FOR
ANNEXATION AND CONFERRING JURISDICTION)	ORDERLY ANNEXATION
OVER SAID AREA IN THE MINNESOTA)	(MARION AREA #5)
MUNICIPAL BOARD OR ITS SUCCESSOR)	
PURSUANT TO MINNESOTA)	
STATUES §414.0325, Subd. 1)	

WHEREAS, the City of Rochester (hereinafter "City") and Town of Marion (hereinafter "Town") agree that given the potential health threat from individual sewage treatment systems within the area designated in Exhibit A, there is a need for municipal sanitary sewer and water services; and

WHEREAS, the City and Town agree that orderly annexation and extension of municipal sanitary sewer or water services to areas needing such service would benefit the public health, safety and welfare of the entire community, and the City currently has authority to collect local sales tax funds to pay a portion of the costs for the extension of sewer or water services to developed areas within the Town; and

WHEREAS, the City and Town agree that there is a public need for the coordinated, efficient and cost effective extension of City sewer and water in accordance with existing and future needs to promote the public health and safety by protecting the region's ground water supply and surface waters; and

WHEREAS, the property described in the attached Exhibit A lies within the Urban Service Area of Rochester, is presently urban or suburban in nature or about to become so and the City is capable of providing public sanitary sewer, water and storm water facilities within a reasonable time; and

WHEREAS, the extension of public sanitary sewer and water by the City can only be provided in prioritized phases if the process and timing of annexation is clearly identified and jointly agreed upon in advance of the capital planning, commitment and expenditure necessary on the part of the City; and

WHEREAS, the establishment of a process of orderly annexation of said lands will be of benefit to the residents and owners of said lands, and permit the City to extend necessary municipal services in a planned and efficient manner; and

WHEREAS, for the areas designated in Exhibit A, the City and the Town desire to accomplish the orderly annexation of said areas and the extension of municipal services in a mutually acceptable and beneficial manner without the need for a hearing before the Minnesota Municipal Board and, with the purpose of avoiding a dispute over the annexation of the property described in said Exhibit A, enter into this joint resolution for orderly annexation pursuant to Minnesota Statutes §414.0325, Subd. 1.

1

RECD. BY JAN 28 2000

NOW, THEREFORE, BE IT RESOLVED by the City of Rochester and the Town of Marion as follows:

1. The City and Town hereby designate that property situated in the Town of Marion, County of Olmsted, State of Minnesota, which is legally described on the attached Exhibit A, which is incorporated herein by reference, as in need of orderly annexation pursuant to Minnesota Statues §414.0325. For ease of reference, the area legally described in Exhibit A is shown on the attached map, Exhibit B.

2. The Town of Marion hereby withdraws any objections filed and agrees to not file any objections with the Minnesota Municipal Board, or such other agency which may undertake those duties and responsibilities currently held by the Minnesota Municipal Board ("successor"), concerning the City's desire or request to annex any of the property described on the attached Exhibit A. The Town of Marion further agrees that if it has filed any objections with the Minnesota Municipal Board, or its successor, to the annexation to the City of any of the property described in attached Exhibit A, the filing of this Joint Resolution with the Minnesota Municipal Board or statutory equivalent, shall constitute sufficient notice of the withdrawal of the objections.

3. The lands designated in Exhibit A attached hereto shall be subject to future annexation to the City pursuant to the terms and conditions of this joint resolution and shall constitute the "orderly annexation area" otherwise described in this joint resolution. The City and Town agree that the area legally described in Exhibit A is designated as in need of orderly annexation and contains approximately 159 acres.

4. Any part or all of the lands described in Exhibit A may, except as otherwise provided, be annexed to the City no earlier than January 1 of the year five years after the substantial completion of a water or sewer project providing water or sewer service to the area. The determination of substantial completion shall be made by the City's Department of Public Works who shall provide written notice of its determination to the Town Board.

5. Annexation under this joint resolution shall be initiated by the adoption of a resolution by the City. No review by or recommendation from the City of Rochester Planning and Zoning Commission regarding the adoption of a specific annexation resolution is necessary, except as is hereinafter provided.

6. The City and Town agree that upon the occurrence of any event triggering annexation as provided in this Joint Resolution of the area designated in Exhibit A or any portion thereof, any signatory to this Joint Resolution may initiate annexation of any area designated in Exhibit A by submitting a resolution so providing, along with a copy of this Joint Resolution, to the Minnesota Municipal Board, or its successor, the Town of Marion, and the Olmsted County Auditor/Treasurer. The resolution for annexation shall contain the boundary description of the area to be annexed and, pursuant to Minnesota Statutes Section 414.01, subd. 14 and Section 414.0325, subd. 1a, shall contain the City's estimates of the population and number of households contained in the area to be annexed and the estimate of electrical service cost differences at the time of annexation.

The City and Town agree that no alteration of the stated boundaries is appropriate, that no consideration by the Minnesota Municipal Board is necessary, and that all terms and conditions for annexation of the area legally described in Exhibit A, or any portion thereof, are provided for in this Joint Resolution. Pursuant to Minnesota Statutes Section 414.0325, upon receipt of a resolution of any signatory to the Joint Resolution for annexation of the area described in Exhibit A, or any portion thereof, the Minnesota Municipal Board may review and comment, but shall, within thirty (30) days of receipt of said resolution, order the annexation of the area described in the resolution in accordance with the terms and conditions of this Joint Resolution.

7. Notwithstanding the annexation time line set forth in paragraph 4, any lands contained in the orderly annexation area may be annexed to the City prior thereto upon adoption by the City of a resolution following the procedures as prescribed in paragraph 6 and whenever:

- (a) a majority of the property owners submit a petition for annexation or otherwise indicate their interest to the City or Town in being annexed and receiving sanitary sewer or water service. The City may consider annexation of said lands after first having the proposal reviewed by the City Planning and Zoning Commission and receiving a recommendation from that body;
- (b) a landowner abuts the City limits and said landowner files a petition for annexation with the City. In such instance, review by the Rochester Planning and Zoning Commission shall not be required prior to the City acting upon said petition;
- (c) a landowner seeks to develop a residential, commercial, industrial, or governmental use on land which is platted or subdivided or which is proposed to be platted or subdivided for development at a density of more than one unit per 40 acres. In such instances, the City may immediately annex the area proposed to be developed and the adjacent necessary land which, in the City's discretion, is needed to extend municipal sewer or water service to the area to be annexed; or
- (d) the land is owned by a private person but is completely surrounded by land within the City. In these events the land may be annexed immediately by the City.

Provided further, that the parties hereto may revise the annexation schedule otherwise set forth in paragraph (4) upon the recommendation of the Olmsted County Health and Planning Departments that the continued use of private sewer systems in the orderly annexation area present an immediate threat to public or private water supplies.

8. Pursuant to the provisions of Minnesota Statutes §414.0325, Subd. 5, the parties agree that the City may, after the effective date of this Joint Resolution, extend its municipal planning and land use controls to the property described in Exhibit A prior to annexation. To establish its municipal planning and land use controls, the City shall adopt a resolution identifying the boundaries of the real property subject to municipal controls and the specific zoning district(s) classification(s) of the subject lands as defined under the Rochester Zoning Ordinance and Land Development Manual. A copy of the resolution shall be filed with the Town, the Olmsted County Administrator, and the Olmsted County Recorder's Office.

9. Lands ordered annexed pursuant to this joint resolution shall not be subject to any differential taxation as referenced in Minnesota Statutes §414.035. Property taxes payable on annexed land shall continue to be paid to the Town for the entire year in which the annexation becomes effective. If an annexation becomes effective on or before August 1 of a levy year, based on the date specified in the order from the Minnesota Municipal Board, the City may levy on the annexed area beginning with that same levy year. If the annexation becomes effective after August 1 of a levy year, the Town may continue to levy on the annexed area for that levy year. Thereafter property taxes on the annexed land shall be paid to the City.

10. The City shall, in appropriate circumstances, provide notification that the cost of electric utility service to the customers on the property subject to this joint resolution may change when the land is annexed to the City if and when the provider of electrical service is transferred from People's Cooperative Power Association to Rochester Public Utilities. As of the date of this joint resolution, the estimate of the difference in overall electrical service costs between the two providers is minimal. A resolution of the City to annex certain property subject to this joint resolution, as referenced in paragraph 7, shall contain a cost estimate of any change in electric utility services, including rate changes and assessments resulting from the annexation.

3

11. It is the City's intention to provide only sanitary sewer and/or water service to developed lands in the annexation area prior to annexation pursuant to this joint resolution. Thereafter, any other or additional local improvements may be installed by the City in an annexed area:

- (a) upon a petition brought pursuant to Minnesota Statutes, Chapter 429, by the benefited property owner or owners; or,
- (b) when three-fourths (3/4) of the City Council determine that it is in the public interest of the residents of the City and of any lands to be assessed to construct such local improvement; or,
- (c) when the City and Town enter into an Intergovernment Agreement providing for the sharing of costs for the local improvement where the sharing of costs is based on the number of years the improvement shall be in the Town as compared to the improvement's life expectancy.

12. The City shall have exclusive control over the nature and extent of the installation of municipal sewer or water. This includes the design and construction of any sewer or water system serving an area of the Township prior to annexation. The Town, by this agreement, does hereby authorize the City to enter upon the Town roads for the purpose of constructing, installing, and maintaining any and all sewer and water facilities, without the need for any further permit or easement. The City shall reimburse itself for the cost of installing municipal services by entering into connection agreements with individual property owners. The City and Town recognize that the connection agreements will require payments by the property owners prior to annexation of the property into the city, and that the payments are appropriately levied as unpaid charges pursuant to Minn. Stat. Chapters 429 and. 444. The City shall furnish to Town by November 15th of each appropriate year a list of properties subject to connection agreements and the amount of special assessments to be collected from each property. The City shall also provide a list of those properties for which delinquent water and sewer bills are outstanding. The Town shall certify, on behalf of the City, these amounts to the Olmsted County Auditor/Treasurer for inclusion in the Real Property Tax Statement due and payable in the following calendar year. The certification shall direct the Olmsted County Auditor/Treasurer, to collect and disburse the assessment amounts directly to the City of Rochester. In the event the County Auditor/Treasurer is unwilling to disburse the funds to the City, the Town shall remit these funds to the City within 30 days of its receipt of the funds from the County. The City shall assume the responsibility for certification of the special assessments and service charges upon annexation of the properties into the City.

13. Nothing in this joint resolution shall relieve the Town of its responsibilities for the regular and normal maintenance of the existing infrastructure of roads, drainage facilities, and street signs until the property described in the attached Exhibit A has been annexed into the City.

- 14. <u>Disputes and Remedies</u>. The City and Township agree as follows:
- a. Negotiation. When a disagreement over interpretation of any provision of this Joint Resolution shall arise, the respective City and Township will direct staff members as they deem appropriate to meet at least one time at a mutually convenient time and place to attempt to resolve the dispute through negotiation.
- b. Mediation. When the parties to this Joint Resolution are unable to resolve disputes, claims or counterclaims, or are unable to negotiate an interpretation of any provision of this Joint Resolution, the parties may mutually agree in writing to seek relief by submitting their respective grievances to non-binding mediation.

Adjudication. When the parties to this Joint Resolution are unable to resolve disputes, claims or counterclaims, are unable to negotiate an interpretation of any provision of this Joint Resolution or are unable to agree to submit their respective grievances to non-binding mediation, either party may seek relief through initiation of an action in a court of competent jurisdiction. In addition to the remedies provided for in this Joint Resolution and any other available remedies at law or equity, in the case of a violation, default or breach of any provision of this Joint Resolution, the non-violating, non-defaulting, or non-breaching party may bring an action for specific performance to compel the performance of this Joint Resolution in accordance with its terms.

15. <u>Modification/Amendment</u>. This Joint Resolution shall not be modified, amended, or altered except upon the written joint resolution of the City and the Township duly executed and adopted by the City Council and Township Board of Supervisors and filed with the Minnesota Municipal Board or its successor.

¢.

16. <u>Governing Law; Severability</u>. This Joint Resolution for Orderly Annexation is made pursuant to, and shall be construed in accordance with the laws of the State of Minnesota. In the event any provision of this Joint Resolution is determined and adjudged to be unconstitutional, invalid, illegal or unenforceable by a court of competent jurisdiction, the remaining provisions of this Joint Resolution shall remain in full force and effect, and the parties hereto shall negotiate in good faith and agree to such amendments or modifications of or to this Joint Resolution or other appropriate actions as shall, to the maximum extent practicable in light of such determination, implement and give effect to the intentions of the parties hereto.

17. <u>Entire Agreement</u>. The terms, covenant, conditions, and provisions of this Joint Resolution, including the present and all future attachments, shall constitute the entire agreement between the parties, superseding all prior agreement and negotiations, regarding the annexation area. This Joint Resolution shall be binding upon and inure to the benefit of the respective successors and assigns of the City and Town.

18. <u>Effective Date: Termination</u>. This resolution shall be effective immediately upon its adoption by the parties and its filing, by the City and Town, with the Minnesota Municipal Board. The obligations of the parties to one another according to the terms of this resolution shall terminate at such time that the entire area designated in Exhibit A has been annexed to the City, or at such time that the City and Town mutually agree in writing that this joint resolution shall be terminated.

19. <u>Notices</u>. Any notices required to be sent under the terms of this agreement shall be considered sufficient notice if mailed by first class U.S. mail to the City of Rochester, City Administrator's Office, 201 4th Street SE, Rochester, MN 55904, and to the Town of Marion, Marion Town Clerk, 2850 Oakview Court SE, Rochester, MN 55904.

5

PASSED AND ADOPTED BY THE COMMON COUNCIL OF THE CITY OF ROCHESTER, MINNESOTA THIS 2011 DAY OF SEPTEMBER, 1999.

PRESIDENT OF SAID COMMON COUNCIL

ew ATTEST: C

APPROVED THIS <u>21st</u> DAY OF <u>SEPTEMBER</u>, 1999.

MAYOR OF SAL **5** CITY

(Seal of the City of Rochester, Minnesota)

PASSED AND ADOPTED BY THE TOWN OF <u>MARLON</u>, MINNESOTA, THIS <u>14</u> TH DAY OF <u>JEPT.</u>, 1999.

ĊĦĀĪRMA

ATTEST:

Zone\order.annex.marion5doc





Planners

 1648 Third Avenue S.E., Rochester, MN 55904
 507-289-3919

 1604 Riverview Lane, Northfield, MN 55057
 507-645-0964

507-289-3919 Fax 507-289-7333 507-645-0964 Fax 507-645-2842

and Surveyors

PROPOSED ORDERLY ANNEXATION DESCRIPTION (AREA #5)

FOR: CITY OF ROCHESTER

DATE: OCTOBER 14, 1999

That part of the Northwest Quarter of Section 21, Township 106 North, Range 13 West, Olmsted County, Minnesota, described as follows:

Beginning at the northwest corner of said Northwest Quarter; thence North 89 degrees 29 minutes 48 seconds East, assumed bearing, along the north line thereof, 1313,29 feet to the east line of the West Half of said Northwest Quarter; thence South 01 degree 23 minutes 50 seconds East, along said east line, 943 feet more or less to the northerly right of way line of C. S. A. H. No. 36; thence southeasterly along said northerly right of way line. 1225 feet more or less, to the easterly extension of the north line of Lot 41, AUDITOR'S PLAT "C"; thence westerly along said line and the north line of Lot 41, a distance of 383.60 feet to the northwest corner thereof; thence southerly along the east line of Lot 40 in said AUDITOR'S PLAT "C", 128.41 feet to the southeast corner thereof; thence westerly 717 feet more or less to the easterly right of way line of 42nd Avenue Southeast; thence northwesterly along said easterly right of way line, 132 feet more or less to the north line of said Lot 40; thence southwesterly 66 feet more or less to a point on the westerly right of way line of said 42nd Avenue Southeast and on the south line of Lot 37 in said AUDITOR'S PLAT "C"; thence westerly along said south line, 889 feet more or less to the west line of the Northwest Quarter of said Section 21; thence North 01 degree 23 minutes 49 seconds West, along said west line, 1906 feet more or less to the point of beginning.

Also:

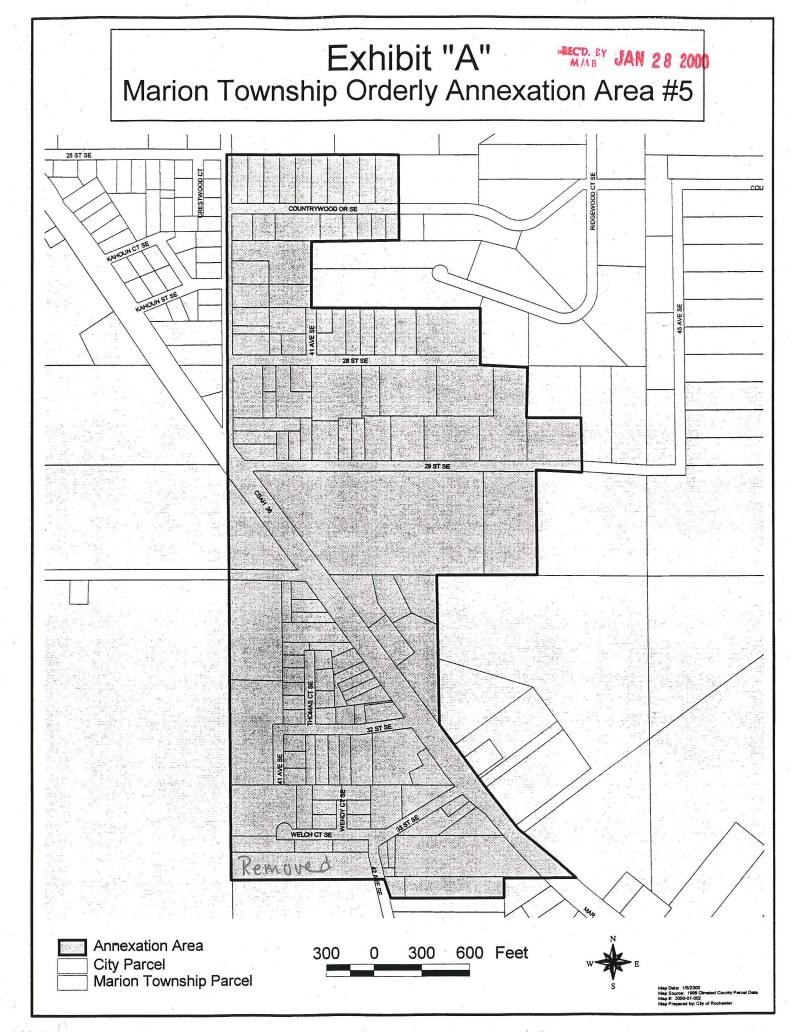
That part of the Southwest Quarter of Section 16, Township 106 North, Range 13 West, Olmsted County, Minnesota, described as follows:

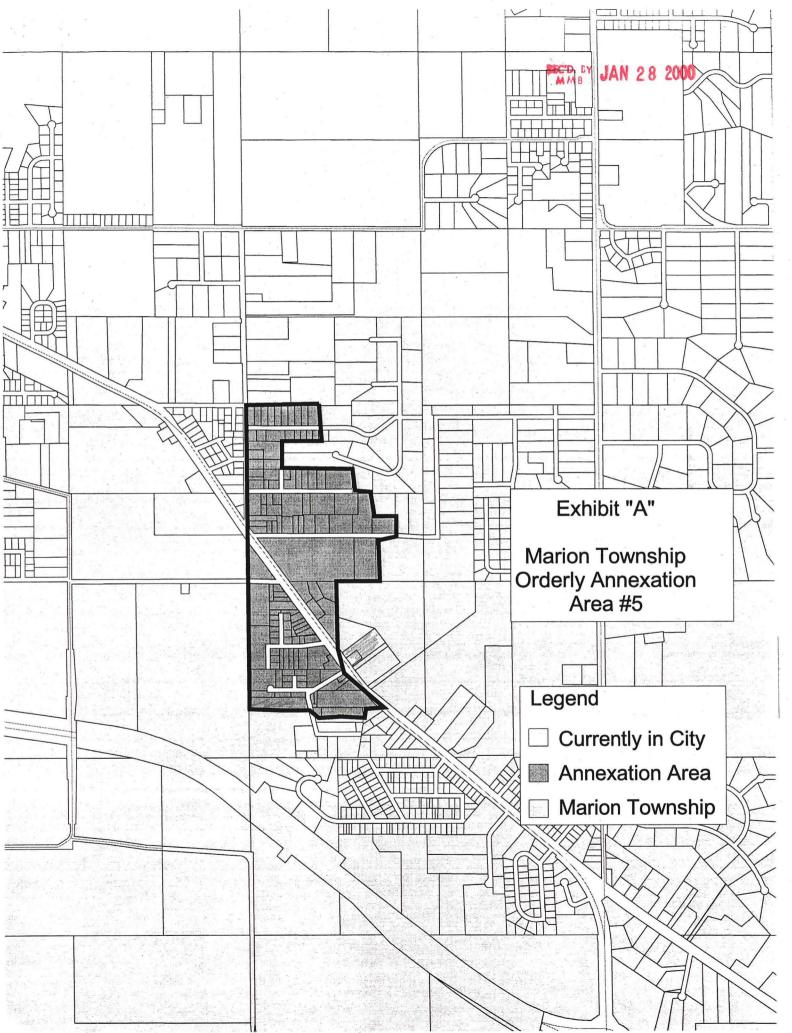
Beginning at the northwest corner of the Southwest Quarter of said Section 16; thence North 89 degrees 18 minutes 59 seconds East, assumed bearing, along the north line thereof, 1089.00 feet to the northeast corner of HYLAND VIEW SUBDIVISION NUMBER TWO; thence South 01 degree 08 minutes 37 seconds East, along the east line of said SUBDIVISION and along the east line of HYLAND VIEW, 536.15 feet to the southeast corner of said HYLAND VIEW; thence South 89 degrees 18 minutes 59 seconds West, along the south line of HYLAND VIEW, 561.01 feet to the northerly extension of the east line of Lot 4, Crystal Spring Subdivision; thence South 01 degree 08 minutes 37 seconds East, along said line and along the east line of said Lot 4, a distance of 416.25 feet to the northwest corner of Lot 7 in said Subdivision; thence North 89 degrees 24 minutes 23 seconds East, along the north line of said Subdivision, 1056.00 feet to the northeast corner of said Subdivision; thence South 01 degree 08 minutes 37 seconds East, along the east line thereof, 363.00 feet to the south line of the North Half of the Southwest Quarter of said Section 16; thence North 89 degrees 24 minutes 23 seconds East, along said south line, 290.11 feet to a point distant 559.89 feet east of the northwest corner of the Southeast Quarter of the Southwest Quarter of Section 16; thence South 01 degree 06 minutes 07 seconds East, parallel with the west line of said Section, 299.00 feet; thence North 89 degrees 24 minutes 23 seconds East, parallel with the west line of said Section, 299.00 feet; thence North 89 degrees 24 minutes 23 seconds East, parallel with the north line of said Southwest Quarter, 345.17 feet; thence South 01 degree 06 minutes 07 seconds East, parallel with the west line of said Southeast Quarter, 364.20 feet; thence South 89 degrees 24 minutes 23 seconds West, 290.87 feet to the northeast corner of OUTDOOR THEATRE SUBDIVISION; thence South 01 degree 15 minutes 12 seconds East, along the east line thereof, 654.40 feet to the south line of said Section 16; thence South 89 degrees 29 minutes 48 seconds West, along the south line thereof, 1927.31 feet to the southwest corner thereof; thence North 01 degree 08 minutes 37 seconds West, along the west line of said Section 16, a distance of 2629.14 feet to the point of beginning.

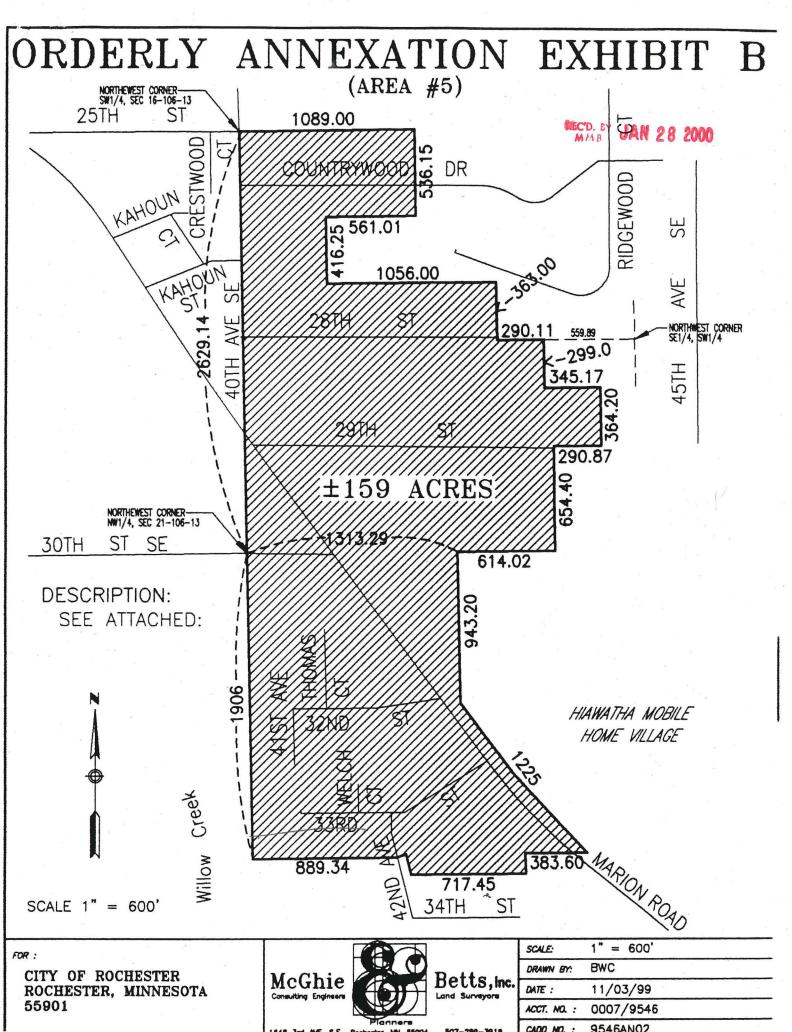
D. BY JAN 28 2000

Containing in all, 159 acres more or less.

This proposed annexation area is to include all public right-of-ways and easements within the above described areas.







MAB JAN 28 200

SURVEYOR'S AFFIDAVIT

I, Larry J. Shannon, a Land Surveyor licensed under the laws of the State of Minnesota, hereby certify that the attached EXHIBIT B describes the same property as shown on the attached EXHIBIT A, Marion Township Orderly Annexation Area # 5.

1-7-2000 Date

Jany A. Shannon Larry J. Spannon, LS 16096

STATE OF MINNESOTA

)SS

)

COUNTY OF DODGE

The foregoing instrument was acknowledged before me this l_{l} day of January, 2000, by Larry J. Shannon, LS 16096.

BLHL DAUTS Notary Public, Dodge County, MN

My Commission Expires: 1-31-2-000

BETH DAVIS NOTARY PUBLIC-MINNESOTA MISSION EXPIRES 1-31-2000

This Instrument was prepared by:

McGHIE & BETTS, INC. 1648 Third Avenue SE Rochester, MN 55904 PH: 507/289-3919 FAX: 507/289-7333