ORDINANCE NO. 236

AN ORDINANCE RELATING TO THE ANNEXATION TO THE CITY OF MORA OF CERTAIN LANDS SITUATED IN ARTHUR TOWNSHIP, KANABEC COUNTY, MINNESOTA

The City of Mora does ordain:

Section 1: That pursuant to the provisions of M.S.A. 414.033, Subd. 2 and upon a finding by the City Council that such properties presently owned by the City of Mora, Minnesota and therefore are deemed to be urban or suburban in character for the purpose of the Mora Municipal Waste Water Treatment Plant, the following described lands are hereby annexed by the City of Mora and shall henceforth be included within and be a part of the corporate limits of the City of Mora, Minnesota, to-wit:

Track 1

That part of the Northeast Quarter of the Northwest Quarter and the Northwest Quarter of the Northeast Quarter (North of Railroad right-of-way) of Section 15, Township 39N, Range 24W, Kanabec County, Minnesota

19.8 Acres Owned by the City of Mora

<u>Track 2</u> That part of the East half of the Southeast Quarter of the Southwest Quarter of Section 10, Township 39N, Range 24W, Kanabec County, Minnesota.

20.34 Acres Owned by the City of Mora

All of said lands being subject to all easements, roadways, and restrictions of record.

Section 2: All ordinances and portions of ordinances inconsistent herewith are hereby repealed to the extent of such inconsistency.

Section 3: This ordinance shall be in full force and shall take effect from and after its passage, publication and after filing copies hereof that the Minnesota Municipal Board, the Kanabec County Auditor, Secretary of State of the State of Minnesota, the Town Board for Arthur Township and final approval by the Minnesota Municipal Board and after compliance with any and all other provisions of applicable law.

Passed and approved by the City Council in and for the City of Mora, Minnesota, this 17th day of September, 1991.

George Wallace, Mayor

ATTEST:

Dorothen Re Callum

Dorothea McCallum, City Clerk

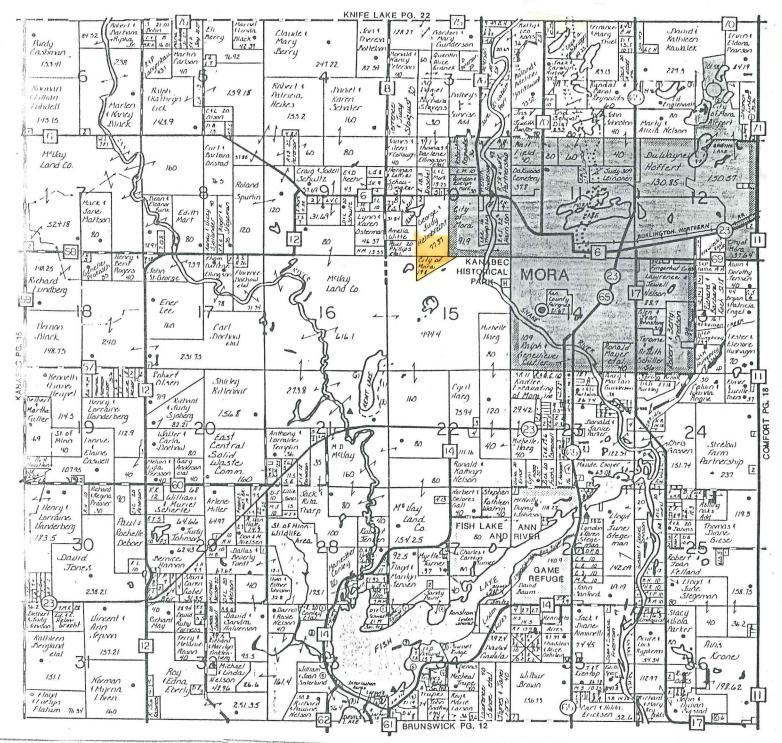
RECT. BY OCT 0 9 1991

MMB

RECTD. BY SEP 27 1991

ARTHUR

T.39N. - R.24W.



TRACKZ

/ 78

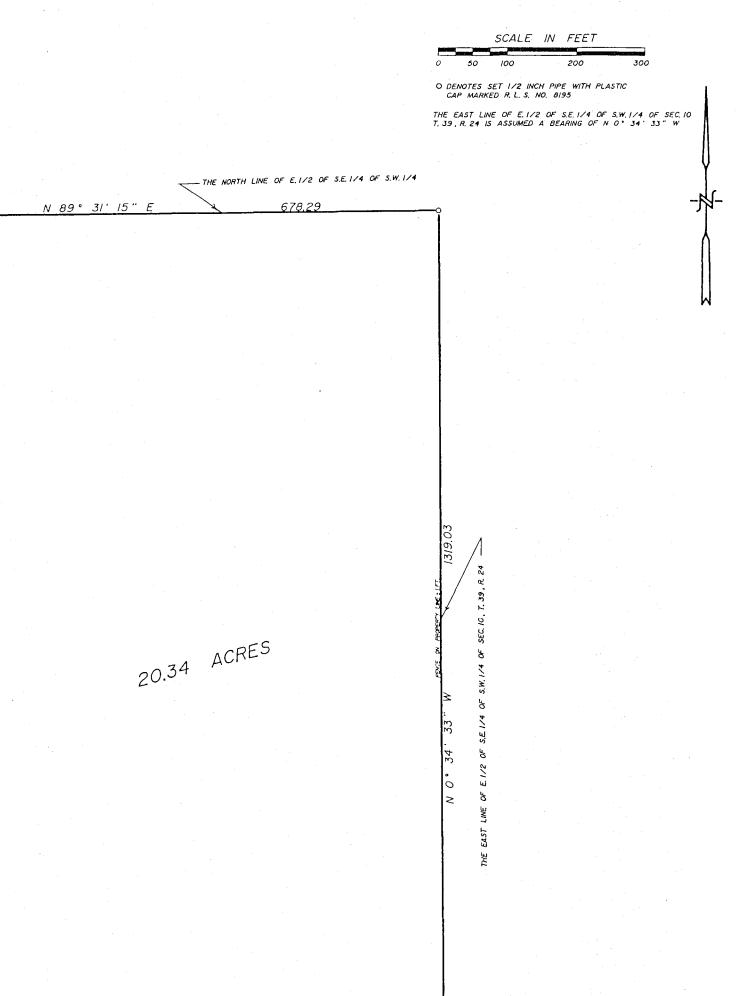
er (f

1919

MMB SEP 27 1991

CERTIFICATE OF SURVEY FOR:

THE CITY MORA OF

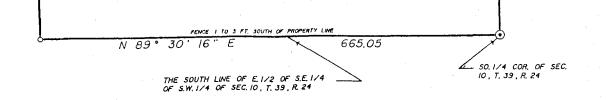


Geo Helderaht Prop

THE WEST LINE OF E.1/2 OF S.E.1/4 OF S.W.1/4 OF SEC. 10

30

1319.



I hereby certify that this is a true and correct representation of a survey of the boundaries of the East Half of the Southeast Quarter of the Southwest Quarter of Section 10, Township 39, Range 24, Kanabec County, Minnesota.

And of the location of all visible encroachments, if any, from or on said land. As surveyed by me Eleventh day of July, 1991.

A Y KAGY STALL

La ante par Charles Carles Charles and a straight of the constraint of the second second second second second s

M. B. Eace

M. B. Rude Land Surveyor Minnesota Registered License No. 8195

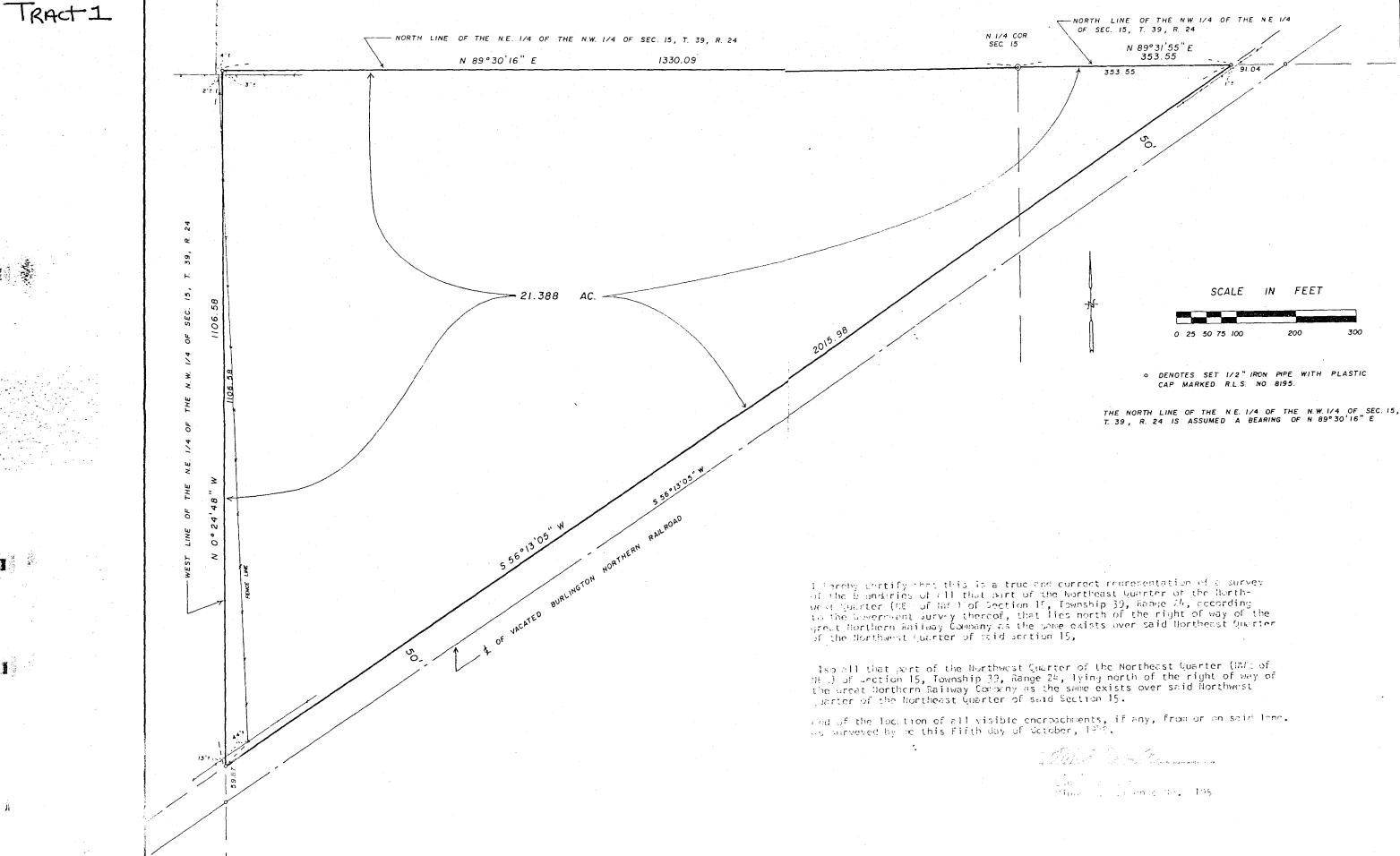
le 14 D

1. 2 / J. 7. 19

1 . 10.00

THE OF CITY MORA

1



RECTD. BY SEP 27 1931 MME